

MAKE A PLAN. BUILD A KIT. HELP EACH OTHER.

- Event Held on April 22^{ND} , 2014 (earth day)
- Community Preparedness and Resilience

• SIMPLE AND EASY TO UNDERSTAND MESSAGE

• Nearly 300 people attended

• Collaboration between a number of City Agencies

MAKE A PLAN

• WORK WITH
EXPERTS FROM THE
CITY TO CREATE A
FAMILY EMERGENCY
PLAN AT THE
EVENT.

• Maps with Evacuation Routes, Shelter Locations, Hospitals, Schools, Etc.





EME(GENC) KIT



BUILD A KIT


FREE EMERGENCY KITS

MATERIALS PROVIDED

- Crank/Battery Radio
- FLASHLIGHT & BATTERIES
- WATER BLADDER
- FIRST AID KIT
- Personal Fan
- MANUAL CAN OPENER
- WHISTLE
- Dust Masks
- SANITIZING WIPES
- SANITARY BAGS
- Help/Safe Sign

HELP / SAFE

- BUILDS
 NEIGHBORHOOD
 ASSISTANCE
 CAPACITY
- LETS
 NEIGHBORS
 KNOW IF YOU
 NEED
 ASSISTANCE BY
 PLACING
 APPROPRIATE
 SIDE IN WINDOW



HELP EACH OTHER















TURTLE











KIDS ACTIVITIES





VIDEOS

• Collecting Personal Experiences

Video Interviews at the event

• GATHERING PERSONAL STORIES OF HAZARD EVENTS

• IDENTIFY STEPS MOVING FORWARD

PREPAREDNESS CAMPAIGN

COMMUNITY MEETINGS IN
 NEIGHBORHOODS MOST VULNERABLE TO
 HEAT AND FLOODING

- COLLABORATION WITH CITY AGENCIES, NON-PROFITS, AND LOCAL BUSINESSES
- CONTINUING IN SMALLER NEIGHBORHOOD MEETINGS AND EVENTS

A MORE SUSTAINABLE & RESILIENT BALTIMORE

A MORE SUSTAINARI E & RESILIENT BALTIMORE

OME CLIMATE CHANGE +

DISASTER PREPAREDNESS +

FLOOD INFORMATION +

ENERGY EFFICIENCY

BLO

Responding through preparedness, adaptation, & mitigation

STEPS YOU CAN TAKE

GET PREPARED

ENERGY PERFORMANCE

ENERGY, FEATURED

ENERGY

FEATURED

PREPAREDNESS

TRANSLATE THIS SITE!

THIS SITE! WELCOME + ABOUT

FEATURED

En Español

DOWNLOADS

Climate Action Plan

DP3 Plan

Isabel Map of impact

Preliminary Flood Rate Insurance Maps (FIRM)

The Baltimore Sustainability Plan



EVERY DAY, TIPS

TIPS FOR EVERY DAY



ON THE GO, TIPS

TIPS ON THE GO

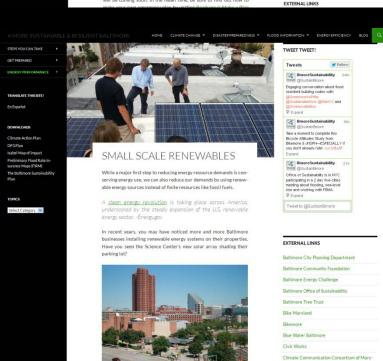
@ HOME, FEATURED, TIPS

TIPS @ HOME

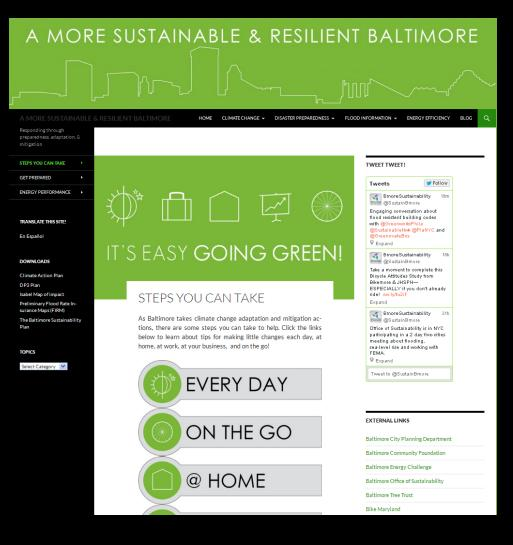
TOPICS

Select Category V






Compare Floodplain Maps!



LINK TO STATE AND OTHER OVERLAPPING EFFORTS



QUESTIONS?

KRISTIN.BAJA@BALTMORECITY.GOV